


## FOX RIVER FLOOD COMMISSION

June 19, 2019



#### Agenda

- Introductions
- Meeting minutes approval
- Public Act 100-0730
- Extent and Character of the Affected Areas
- Shortfalls in Existing FloodControl Practices
- Basic Structure andFormation of a Coalition
- Next Steps



- Amends the Flood Control Act of 1945
- Creates the Flood Control Commission for the Fox River Watershed
- Created to study and develop integrated floodplain management coalition
- Requires a report be provided to the General Assembly by December 31, 2019

**PUBLIC ACT 100-0730** 

## COMMISSIONER APPOINTMENTS – 20 OF 33

- Senate President appoints 5
- Minority Leader of Senate appoints 5
- Speaker of the House appoints 5
- Minority Leader of House appoints 5
- Governor or his designee
- IEMA Director or her designee
- County Board Chairman for Lake,
   McHenry, Kane, and DuPage appoint
  - ▶ One Stormwater Committee member
  - One Municipal Member
- Will County Executive appoints stormwater member and municipal member
- Chaired by IDNR

## WHAT DOES THE ACT REQUIRE? (TODAY'S AGENDA)

A report by December 31, 2019 addressing:

- 1. Extent and character of areas affected
- 2. Shortfalls in existing flood control practices
- 3. Basic structure of a Flood Alliance for Fox River communities to:
  - Jointly leverage resources
  - Collaborate on flood preparedness, protection, response, recovery, future damage reduction, and floodplain management education.



## WHAT DOES THE ACT REQUIRE? (continued)

- 4. Strategy and schedule for implementation of Alliance
- 5. Explanation how floodplain management would improve with an Alliance
- 6. Explanation how an Alliance would save taxpayer money
- 7. Statement how Alliance will benefit communities

## EXTENT AND CHARACTER OF AREAS AFFECTED

#### Data Sources – What are we missing?

- Watershed mapping
- Survey Findings
- Discovery Reports and Data
- ▶ Flood Insurance Claims Data
- Floodplain maps
- County Hazard Mitigation Plans
- Zoning maps
- Open space maps
- ▶ CRS Communities
- Repetitive Loss Plans

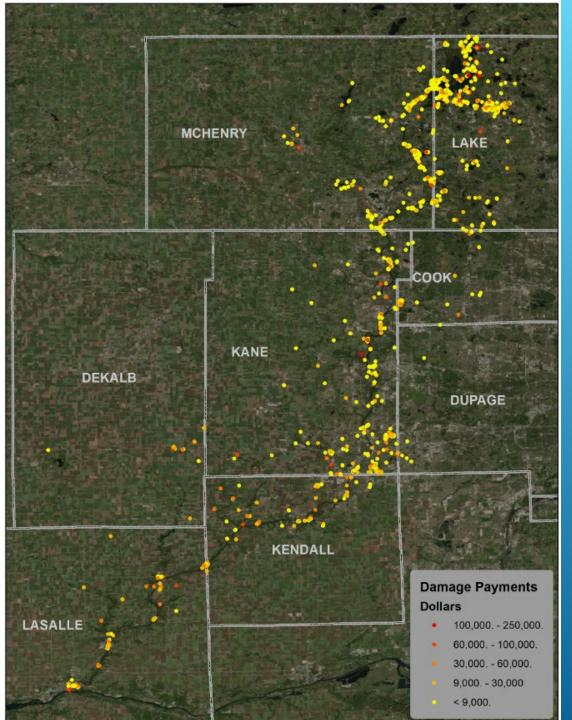






## FOX RIVER WATERSHED

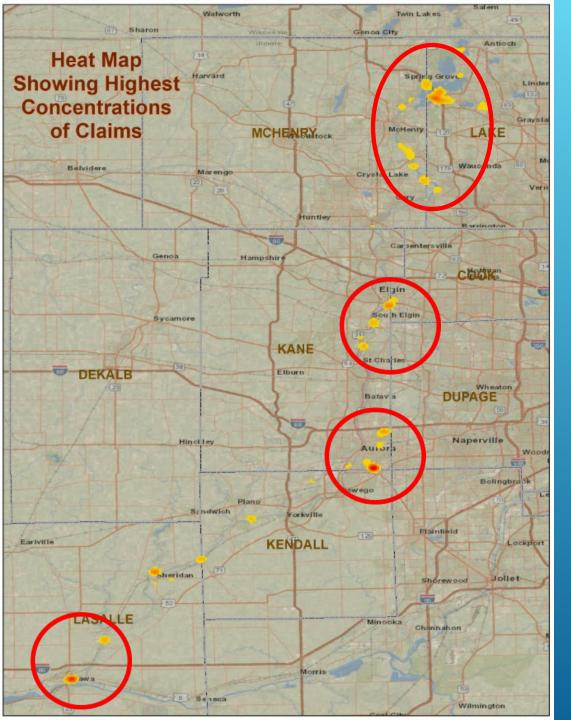
- Fox River watershed is 2657 square miles.
- The watershed starts north of Waukesha, Wisconsin.
- The drainage area in Wisconsin including the Fox River and Nippersink Creek is 934 square miles.



## FOX RIVER WATERSHED FLOOD INSURANCE CLAIMS

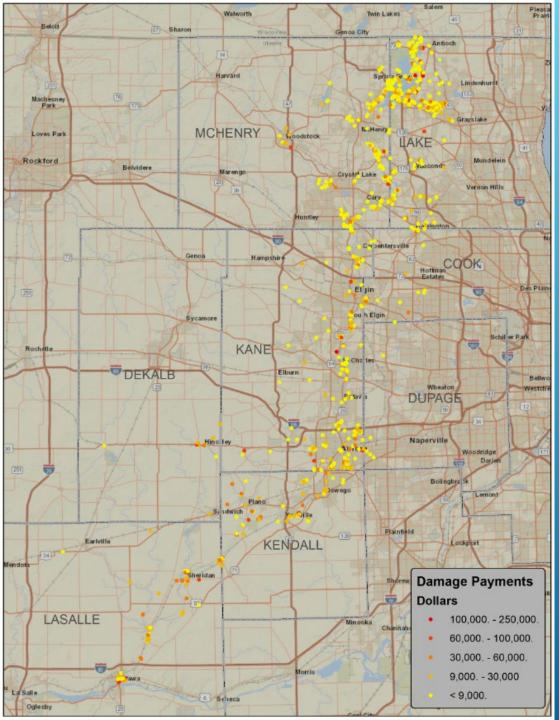
Fox River Watershed
2,657 claims
\$37,589,421 in damages

COUNTY	CLAIMS	PAID
Lake	873	\$10,998,331
Kane	679	\$10,482,878
McHenry	654	\$ 6,486,259
LaSalle	268	\$ 5,894,628
Kendall	121	\$ 2,622,986
Cook	40	\$ 795,340
Dekalb	14	\$ 282,987
DuPage	8	\$ 26,295



## NATIONAL FLOOD INSURANCE PROGRAM CLAIMS CONCENTRATION IN MUNICIPALITIES

COMMUNITY	Claims	Paid Losses
Fox Lake	251	\$3,303,285
Montgomery	120	\$2,794,475
Aurora	206	\$2,589,255
Ottawa	129	\$2,074,485
Elgin	102	\$1,786,836
Sheridan	30	\$1,153,849
Round Lake Bch	110	\$1,060,547
Millington	34	\$ 740,553
South Elgin	45	\$ 585,452
Port Barrington	57	\$ 583,605
Holiday Hills	36	\$ 497,563
Johnsburg	19	\$ 402,654
St. Charles	40	\$ 365,654
Algonquin	41	\$ 349,321
Barrington	11	\$ 209,137



## REPETITIVE LOSS PROPERTIES PER COMMUNITY (NUMBER OF LOSSES)

2 (7) 2 (6) 2 (5) 2 (4)

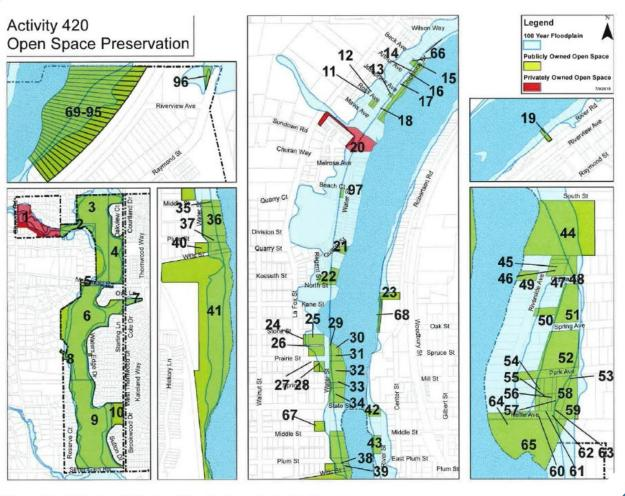
McHenry County	48 (145)	Plano
Fox Lake	35 (103)	McHenry, City
Elgin	18 (50)	Millington
Aurora	9 (36)	Johnsburg
Port Barrington	8 (19)	St. Charles
South Elgin	8 (19)	Sheridan
Holiday Hills	7 (18)	Yorkville
Algonquin	6 (15)	
Spring Grove	6 (13)	(As of June 2019)
Round Lk Bch.	5 (12)	
Montgomery	4 (16)	
Lk. in the Hills	4 (10)	
Fox River Gr.	3 (7)	

## 16 CRS COMMUNITIES/CLASS

- > Aurora 7
- ▶ Bartlett 6
- Carpentersville 6
- DuPage County 6
- ▶ Hampshire 7
- ▶ Lake County 6
- ▶ Lake Forest 7
- ▶ Lake in the Hills 6

- ▶ LaSalle County 8
- ▶ McHenry County 7
- Montgomery 5
- ▶ Ottawa 2
- ▶ South Elgin 5
- > St. Charles 5
- > Sugar Grove 6
- > Sycamore 7

(As of May 2019)



OPEN SPACE
PRESERVATION
EXAMPLE – NEED
INFO ON COMMUNITY
BUYOUTS

Village of South Elgin Impact Adjustment Map. Courtesy of South Elgin, IL.

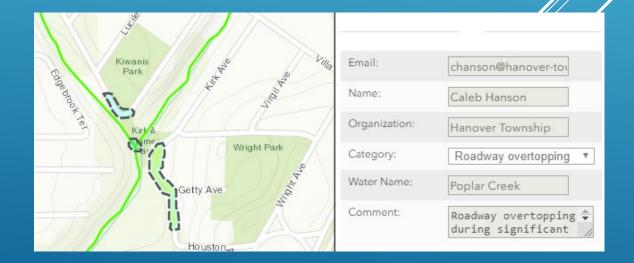
#### SURVEY STATUS/RESULTS

As of June 18, 2019 -14 survey responses – Limited responses on Interactive Map

- Kendall County
- ▶ City of Batavia
- Village of Fox Lake
- Village of Hainesville
- ▶ Village of Hanover Park ▶ Kendall Township
- ▶ Village of Lake Barrington

- Village of Millbrook
- Village of South Elgin
- Village of Spring Grove
- Dundee Township
- Northville Township

- Sugar Grove Township
- Wayne Township






# EXISTING FLOOD CONTROL PRACTICES

#### EXISTING FLOOD CONTROL PRACTICES

#### WHAT ARE WE MISSING?

- Zoning Codes and Comprehensive Plans
- Open Space Preservation
- Local Stormwater and Floodplain Regulations
- State Floodway rules and Public Water restrictions
- Sandbagging
- Buyouts
- Elevations
- \_\_\_\_\_



# SHORTFALLS IN EXISTING FLOOD CONTROL PRACTICES

## SHORTFALLS IN EXISTING FLOOD CONTROL PRACTICES



## BASIC STRUCTURE OF A FOX RIVER COALITION

#### PA 100-3730 Directs the coalition to:

- Jointly leverage resources
- Collaborate on
  - > Flood preparedness
  - ▶ Flood protection
  - Response
  - Recovery
  - > Future damage reduction
  - ➤ Floodplain management education

## BASIC STRUCTURE AND FORMATION OF A COALITION

- Organize the Coalition
- Write a Mission Statement
- Involve public, government agencies and non-profit groups
- Set goals
- Develop an Action Plan
- Adopt and Implement the Plan
- Continue Evaluating and Revising the Plan



## EXAMPLE - Goals of the Illinois Valley Flood Resiliency Alliance (IVFRA)

- Have someone in each community become trained in floodplain management and become a Certified Floodplain Manager
- All communities to join the National Flood Insurance Program's Community Rating System and pursue flood insurance discounts
- 3. Have each community join the Illinois Association for Floodplain and Storm water Management (IAFSM)
- 4. Encourage each community to adopt and enforce higher regulatory standards within their floodplains

## Example of IVFRA Actions


- Alliance of the LaSalle, Grundy, Bureau, Kendall, and Putnam communities, local officials and county emergency managers, to communicate and work together through an informal resiliency plan for the region
- 2. Alliance members meet quarterly to discuss best practices and strategies for flooding
  - Floodplain 101 and Elevation Certificate training conducted by the Illinois
     Office of Water Resources
  - Mitigation grant training conducted by the Illinois Emergency
     Management Agency and Northcentral Illinois Council of Governments
  - Floodplain mapping techniques by the University of Illinois / State Water Survey
  - Flood Fighting School by the U.S. Army Corps of Engineers
  - HAZUS tool and LiDAR acquisition by the University of Illinois

## IVFRA Implementation (continued):

- 3. Towns in the area are working on flood damage prevention ordinances that would fit their specific needs, restrictive zoning, and storm water regulations
- 4. 24 new Certified Floodplain Managers in the 38<sup>th</sup> Senate district
- Good relationships and friendships between IVFRA, Federal Government, and leaders in flood prevention
- 6. Mike Sutfin (City of Ottawa, IVFRA leader) on a federal Homeland Security task force interested in the outcome of this regional alliance and may potentially extend this model on a national level.
- 7. The U.S. Army Corps of Engineers secured Silver Jackets funding to assist the IVFRA in (a) documenting and building upon their action plan and (b) creating a template so that this concept can be replicated, scaled, and shared in other regions

### THE ELEPHANT IN THE ROOM....

- The State Representative who pushed this legislation has resigned.
- The new State Representative is not interested in moving it forward.
- Commissioners/Local communities must take ownership in 2020.
- Is a Fox River coalition needed?
- Do the county emergency management agencies and stormwater agencies fill this role in Upper Fox?



## **NEXT STEPS**

- ► IDNR will compile the survey results
- Commission Meeting in August
  - Set strategy and implementation schedule for a coalition
  - Discuss how a coalition can save taxpayer dollars
  - Discuss benefits to communities through participation in a coalition
- ➤ IDNR will draft the report in September for review in October.





## QUESTIONS?

Marilyn Sucoe@Illinois.gov

## **PROCESS**

#### Organize & Learn

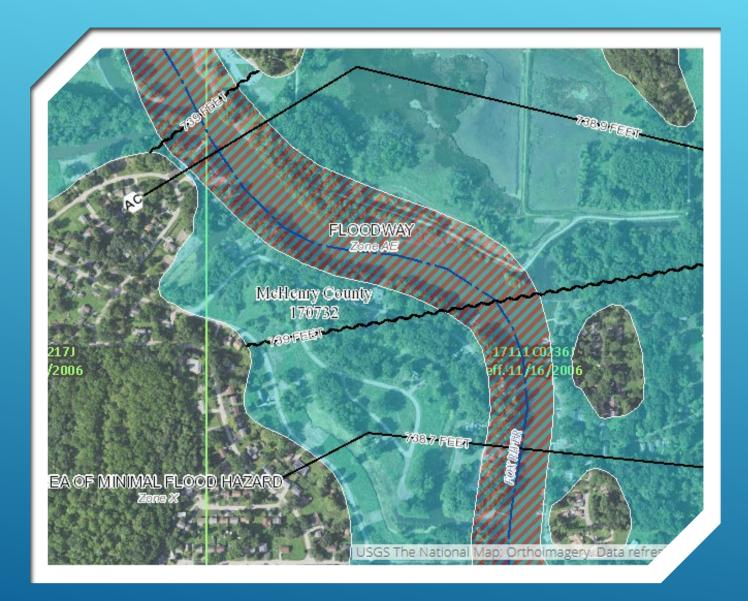
- Determine critical flood issues and extent of areas affected
- Assign tasks for next meeting and set meeting schedules
- Learn about existing alliances in Illinois, their functions and their successes

#### Evaluate & Develop

- Prioritize flood issues to be addressed
- Determine goals, objectives, and practices of a regional coalition/alliance to address critical issues
- Identify related organizations and ongoing activities, and benefits
- Develop recommendations for regional coalition/alliance

#### **Publish**

- Organize findings into chapters
- Determine who will edit the report
- Publish report by December 31, 2019
- Determine next steps



## FLOODPLAIN MANAGEMENT ISSUES

- Buy-outs?
- Elevation?
- Response Plans?
- Flood management?
- Structural solutions?

#### SHORTFALLS IN EXISTING FLOOD CONTROL PRACTICES

- Weak Zoning Boards and Communities
- Sandbagging time consuming, labor intensive, disposal of sand
- Detention basin maintenance
- Waterway channel maintenance
- Rainfall/Storms used in codes not addressing climate change